

BULOKE SHIRE COUNCIL

Road Management Plan

2017-21

Version 4.1

Record of changes

Version Number	Date	Number of figure, table, paragraph or page	Description
3.0	April 2014	Throughout	Total review of the plan, including re- classification to functional hierarchy
3.1	February 2016	Section 7.1 (page 7)	Included reference to 'all weather' condition standard for an Access Road
3.1	February 2016	Section 7.1 (page 7)	Changed name of classification from 'limited access/track' to 'Minor Road' for consistency.
3.1	February 2016	Section 10.0 Inspection frequency table (page 9)	 Changes to inspection frequency: Link roads from quarterly to six monthly Minor Roads from once every five years to 'no periodic inspections – by necessity or request only' All night time inspections to be done by necessity or request
3.1	February 2016	Appendix C – Hazard response table (page 14)	Inclusion of a column for minor roads to state that hazards will be responded to based on instruction from Manager Works.
3.1	February 2016	Appendix C – Hazard response table (page 14)	Alterations to the response times for collector and link road defects to align with resource availability and work schedules.
4.0	February 2017	Title Page (page 1)	Change of title to Road Management Plan 2017-21
4.0	February 2017	Appendix D – Road and Footpath Hierarchy (page 16)	Alteration to the Register of Public Roads
4.0	February 2017	Inspection frequency table (page 9)	Link and collector roads to have night inspections once every two years.
4.1	December 2018	Throughout	Changes to definitions and introduction of proponent funding for crossovers and other road infrastructure. Urban and rural trees School bus route stops and signage

Table of Contents

1.	Introduction4
2.	Purpose of the Plan4
3.	Legislative Basis for the Plan4
4.	Roads for which the Plan Applies5
5.	Management System5
6.	Asset Standards
7.	Classification System
8	Standards for Upgrading and Renewal of Road Assets10
9	Maintenance Standards11
10	Monitoring System and Response11
11	Force Majeure
12	Off-Road Paths
APF	PENDIX A – ASSET MANAGEMENT SYSTEM14
APF	PENDIX B – STANDARDS FOR UPGRADING AND RENEWAL OF ROAD ASSETS 15
APF	PENDIX B – STANDARDS FOR UPGRADING AND RENEWAL OF ROAD ASSETS 15
APF	PENDIX C – DESCRIPTION OF HAZARD AND HAZARD RESPONSE
APF	PENDIX C – DESCRIPTION OF HAZARD AND HAZARD RESPONSE
APF	PENDIX D – ROAD AND FOOTPATH HIERARCHY MAPS

1. Introduction

The Buloke Shire Council (Council) is committed to ensuring that accessible, quality services and facilities are provided to our community.

The development of the Road Management Plan compliments the Council's Council Plan by addressing specific elements of the maintenance and management of the road network, as well as the legislative responsibilities under the Road Management Act 2004.

2. Purpose of the Plan

The purpose of this Road Management Plan is to:

- Detail the management systems for the road management functions under the control of Buloke Shire Council,
- Set the relevant standards in relation to the discharge of duties in the performance of those road management functions,
- Ensure the provision of a safe and efficient road network for use by road users and the community.

3. Legislative Basis for the Plan

This Road Management Plan is prepared in accordance with, Division 5 of the Road Management Act 2004 (the Act), and in accordance with Ministerial Code of Practice – Road Management Plans.

The Plan reflects the purpose and objective of Council as specified under Sections 6 and 7 of the Local Government Act 1989.

In developing the relevant standards detailed in this Plan, Council has had regard to the following Best Value Principles specified under Section 208B of the Local Government Act 1989.

All services must be:

- Measured against quality and cost standards;
- Responsive to the needs of its community;
- Accessible to those members of the community for whom the service is intended;
- Subject to continuous improvement;
- Linked to a program of regular community consultation; and
- Report regularly to the community.

4. Roads for which the Plan Applies

This Plan applies to all roads and pathways for which Council is the coordinating road authority in accordance with Sections 36 and 37 of the Act. The roads are listed in Council's Register of Public Roads.

The register provides a list of the roads for which Council is the Responsible Authority, and includes (where applicable) the following;

- Road name
- Locality
- Date Road became a Public Road
- Start and end description
- Length
- Road Classification
- Footpath Classification
- Surface Type
- Ancillary Areas
- Demarcation Responsibility

Council has determined that those roads and footpaths on the Register of Public Roads are those roads that are considered to be reasonably required for public use. The Register of Public Roads has been adopted by Council and is amended from time to time as required. The Register of Public Roads is available for inspection at Council offices.

Council's responsibility for the operation of arterial roads is detailed in the Code of Practice- Operational Responsibility for Declared Freeways and Arterial Roads.

Where applicable, the details of agreements between the Council and other road authorities, made pursuant to Section 15 of the Act, are also included in the Register of Public Roads.

This Plan does not apply to any driveway or pathway providing access from private property to a public road.

5. Management System

Council's Road Management Plan has been developed within an overall planning framework, which guides Council in identifying community needs and aspirations. Information flow and the decision making process is complex, with the Council Plan, Financial Plan and Annual Budget, providing the framework to a range of supporting Plans and Strategies.

Council's Road Asset Management Plan is a key document in detailing the strategic guidelines and identifying maintenance, renewal and upgrade improvements for the road network. The Road Asset Management Plan takes a lifecycle approach to the management of our road network and identifies the elements necessary for the long term sustainability of our asset. It provides details of the particular actions and resources required to manage the road system.

The management system that Council uses for its road management functions can be summarised in the diagram provided in Schedule A. The flowchart outlines the process for determining asset standards, allocating resources and prioritising works.

6. Asset Standards

Council's road management standards have been developed within the overall planning framework, taking into account community expectations, industry standards, relevant risk factors and available resources.

Maintenance standards and asset performance targets will vary across the road network in line with relevant risk factors such as the nature and volume of traffic using the road, operating speed, the susceptibility of assets to deterioration, the cost effectiveness of repairs and the competing priorities for funding.

For the purposes of the Road Management Plan standards have been defined in terms of:

- The Road and Footpath Classification;
- Standards for Expansion Upgrade and Renewal;
- Standards for Maintenance; and
- Condition Monitoring and Response.

7. Classification System

A new classification system has been developed for both roadways and footpaths, to ensure that appropriate management, engineering standards and planning practices are applied to a road based on its function.

The new functional based classification system also enables more efficient use of resources by allocating funding to those roads that are of higher priority and the costs are better justified.

7.1 Road Classification

In developing the road classification system the following guiding principles have been used:

- Classification system is linked with, and consistent to the Austroads National Functional Road Classification system;
- Classification system is function based;
- Traffic volumes, vehicle type, existing road structure, abutting property use, future demand etc, assist in determining appropriate classification; and
- Width of a road or whether it is sealed is not necessarily criteria that influence a classification.

ROAD CLASSIFICATION				
	A Link Road provides primarily for collecting and distributing traffic from local areas to the wider Arterial Road Network.			
LINK ROAD	It provides connectivity to significant town and rural industries, including farm produce, quarries and tourist's activities.			
	Link Roads cater generally for higher traffic volumes (>150ADT), heavy vehicles and higher travel speeds.			
COLLECTOR ROAD	A Collector Road provides primarily a feeder service to Link Roads. It provides access to local properties in both rural and town areas and access to moderate local rural industries, including farm produce, quarry and tourist activities.			
KOAD	Collector Roads generally cater for moderate traffic volumes (50 - 100 ADT), and medium travel speeds.			
	An Access Road provides primarily all-weather direct access to permanently occupied residential properties and large industries in urban and rural areas.			
	It provides access to limited local rural industries, including some intensive farm produce, quarry, and tourist activities.			
ACCESS ROAD	Access Roads cater generally for lower traffic volumes (20 – 100 ADT), and low travel speeds.			
	Requests to extend, alter or upgrade an access road is at the cost of the landowner/ requestor and needs to be approved by Council and to Council specification.			
	A Minor Road provides primarily dry weather access to undeveloped properties in rural areas.			
MINOR ROAD	It is not required to provide daily access to residences, and may be used for paddock access and fire access			
	Minor Roads cater for very low speeds, low traffic volumes (<10 ADT)			
	Upgrading of a minor road to an access road at the request of a landowner is at the cost of the landowner/requestor and needs to be			

approved by Council and to Council specification.

7.2 Footpath Classification

The footpath classification system has been developed based on the expected usage of the network.

FOOTPATH CLASSIFICATION			
	Provides services to areas with expected high volumes of pedestrian traffic.		
	Generally confined to commercial areas.		
PRIMARY ACCESS ROUTE	Council may as grants or funding become available, replace or build new footpaths.		
	Requests from a resident or landowner for new or extension/additional footpaths are typically at the cost of the resident/landowner and needs to be approved by Council and to Council specification.		
	Provides services to areas with lower expected volumes of pedestrian traffic.		
	Predominantly confined to residential areas.		
SECONDARY ACCESS ROUTE	Council may as grants or funding become available, replace or build new footpaths.		
	Requests from a resident or landowner for new or extension/additional footpaths are typically at the cost of the resident/landowner and needs to be approved by Council and to Council specification.		

7.3 Crossovers / Driveways

CROSSOVER/ DRIVEWAY CLASSIFICATION	
Urban Kerb &Channel	Kerb and channels form a barrier between the road pavement and the nature strip and provides drainage and vehicle assess in key urban area.
	Requests from a resident or landowner for a new/additional/altered crossover or driveway are at the cost of

the resident/landowner and needs to be approved by Council and to Council specification.

7.4 Roadside Fire Breaks

Urban	As per Council Municipal Fire Prevention Plan.
Rural	As per Council Municipal Fire Prevention Plan.
Request for Additional Fire Breaks	Request for additional fire breaks (outside of the Municipal Fire Prevention Plan) requires approval/exemption from DELWP and Council, costs are typically paid for by the requestor.

7.5 Road Drainage

Road Urban Drainage	Council maintains and renews existing drainage.		
	Requests to upgrade or extend drainage systems will		
	be considered by Council in forward works plans.		
	Costs of the upgrade or extension of drainage may be		
	paid for by the adjoining land owners.		
Road Rural Drainage	Council maintains and renews the existing drainage.		
	Requests to upgrade or extend drainage systems will		
	be considered by Council in forward works plans.		
	Costs of the upgrade or extension of drainage may be		
	paid for by the adjoining land owners.		
Urban Swale Drain	A Swale Drain is a shallow channel lined with		
	vegetation, usually grass, used to convey storm		
	water. Construction of vehicle crossovers on all swale		
	drains are the responsibility of the resident/landowner		
	and must be completed to Council specification.		
	Requests for new or additional crossovers are at the		
	cost to the resident/landowner. Ongoing maintenance		
	is the responsibility of the resident /land owner.		
Rural Swale Drain	A Swale Drain is a shallow channel lined with		
	vegetation, usually grass, used to convey storm		
	water. Construction of vehicle crossovers on all swale		
	drains are the responsibility of the resident/landowner		
	and must be completed to Council specification.		
	Requests for new or additional crossovers are at the		
	cost to the resident/landowner. Ongoing maintenance		
	is the responsibility of the resident /land owner.		

7.6 Roadside Trees

Urban Nature Strip Trees	Council considers trees to be an essential and	
	important asset within the urban and rural	
	environment. Trees provide a variety of health, social,	

	economic and environmental benefits as well as improve visual amenity and provide a sense of place. Council will maintain tree clearance as per the Council template. Council typically allows one (1) tree per residential block (where practicable) and all trees must be of the variety recommended by Council. Requests for additional trees including the variety must be approved by Council and will be typically at the cost of the requestor/landholder. Any request to remove healthy trees beyond the standard tree template requires approval/exemption from Council and all costs are to be paid for by the requestor.
Rural Roadside trees	Council considers trees to be an essential and important asset within the urban and rural environment. Trees provide a variety of health, social, economic and environmental benefits as well as improve visual amenity and provide a sense of place. Council will maintain tree clearance as per the Council template.
	Any additional planting of trees on a roadside must be approved by Council, including the variety of tree. All costs are paid for by the requestor.
	Any requests to remove healthy trees beyond the standard tree template requires approval/exemption from Council and all costs are to be paid for by the requestor.

7.7 School Bus Route/Stops

School Bus	Requests for new school bus routes/stops/signs that	
Routes/Stops/Signage	require road upgrades need to be approved and	
	funded by Transport Victoria.	

8 Standards for Upgrading and Renewal of Road Assets

The Standards for construction of new rural local roads and for the expansion, upgrading and renewal of existing rural local roads, have been developed in accordance with the standards described in Schedule B Standards for Urban streets are determined on an individual basis depending on site conditions, traffic and amenity.

The standards take into account road user requirements relating to operational comfort, convenience, safety and the funding resources available to Council. Compatible cross-section, horizontal and vertical alignment will provide users with a consistent quality of service in terms of ride comfort, convenience and a safe facility.

It is not intended that all roads will comply with adopted standards, however any new or refurbishment work should be constructed to the desirable Standard, where practicable. In instances where adopted standards cannot be achieved, professional judgements will be adopted.

9 Maintenance Standards

Maintenance Standards have been developed in consultation with internal stakeholders, the community, an assessment of available historical data and industry standards.

Standards will vary across the road network in line with relevant risk factors such as the nature and volume of traffic using the road, operating speed, the susceptibility of assets to deterioration, the cost effectiveness of repairs and the competing priorities for funding. The variation of maintenance standard across the network is reflected in Council's road classification system.

Council has identified critical maintenance defects for all roads for which it is responsible. For each defect, the following criteria have been developed:

- The level at which the defect is a potential safety hazard; and
- The level at which a defect reaches a desirable performance standard.

In determining the point at which a defect is identified as a potential hazard, Council has referred to industry standards developed by Austroads and VicRoads.

Schedule C provides the hazard description adopted by Council for roads for which it is responsible. The desirable performance standards describe the standard at which maintenance works are to be implemented. They are based on community consultation, available resources and the optimal time to intervene to maximise the life of the road. The performance standards are under development and will form part of Council's Road Asset Management Plan.

10 Monitoring System and Response

Council inspects all roads for which it is responsible on a cyclic basis to identify potential safety hazards, and defects which exceed accepted maintenance standards.

The inspection program reflects the road priority identified in the road classification system and appropriate use of resources.

INSPECTION TYPE	INSPECTION FREQUENCY BY CLASSIFICATION				
	Footpaths (all)	Link Road	Collector Road	Access Road	Minor Road-
Day Time	Yearly	Twice Per Year	Twice per year	Once per year	No periodic inspections – by necessity

					or request only
Night Time	No periodic inspections – by necessity or request only	Once every two years	Once every two years	No periodic inspections – by necessity or request only	No periodic inspections – by necessity or request only

In addition to being identified through the routine monitoring system, defects are logged into Council's Customer Service Request System from other sources, including identification by a customer or road user.

When a defect is identified through routine inspection, or reported from a customer, the defect is logged electronically to identify the nature of the defect, its location, the responsible officer, and the appropriate response.

Bridge Structures are inspected once per year. The VicRoads Level 1 Bridge Inspection form is used to record the annual inspections.

Once identified the defects are then assessed and actioned. Appendix C describes the hazard response adopted by Council for each classification of road.

11 Force Majeure

Council will make every endeavour to meet all aspects of its Road Management Plan. However, in the event of natural disasters and other events including, but not limited to, fires, floods, droughts, and the like, together with human factors, such as lack of Council staff or suitably qualified Contractors, because of Section 83 of the Victorian Wrongs Act 1958, as amended, Council reserves the right to suspend compliance with its Road Management Plan.

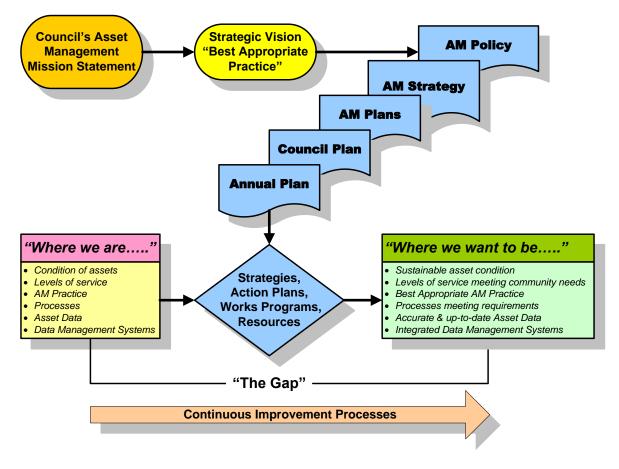
In the event that the CEO of Council, has to, pursuant to Section 83 of the above Act, consider the limited financial resources of Council and its other conflicting priorities, meaning Council's Plan cannot be met, they will write to Council's Officer in charge of its Road Management Plan and inform them that some, or all, of the timeframes and response times are to be suspended.

Once the events beyond the control of Council have abated, or if the events have partly abated, Council's CEO will write to Council's Officer responsible for Council's Plan and inform them which parts of Council's Plan are to be reactivated.

12 Off-Road Paths

Paths, walking tracks and trails which are not located on the Public Roads are not included in the Council Register of Public Roads and are excluded from this Road Management Plan.

These paths are considered off-road and are located in recreation reserves, parklands, or properties for which Council has responsibility. These paths are inspected and maintained by Council in a similar way to the Minor Road-" as detailed in the Appendices of this plan.



APPENDIX A – ASSET MANAGEMENT SYSTEM

Chart –Planning Process Linkages

Council has commenced the process of developing a robust strategic planning process built around a policy framework established through a careful analysis of economic capacity, risk mitigation and soundly based service standards.

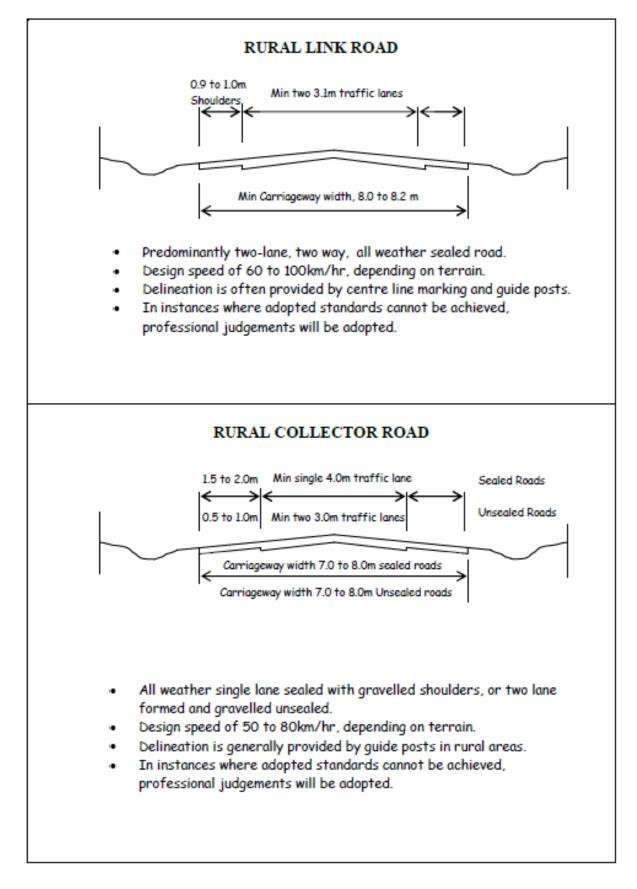
A strong relationship has been developed between asset maintenance, asset renewal and the annual budget decision-making process based on an informed assessment of the resources required to achieve continuous improvement to Council's asset base.

Road expenditure, capital and maintenance, is assessed on the basis of road category, traffic type and volume, road condition, maintenance consumption, associated risk and customer request. A process for evaluating all asset improvement requests has been developed and is in the process of being implemented.

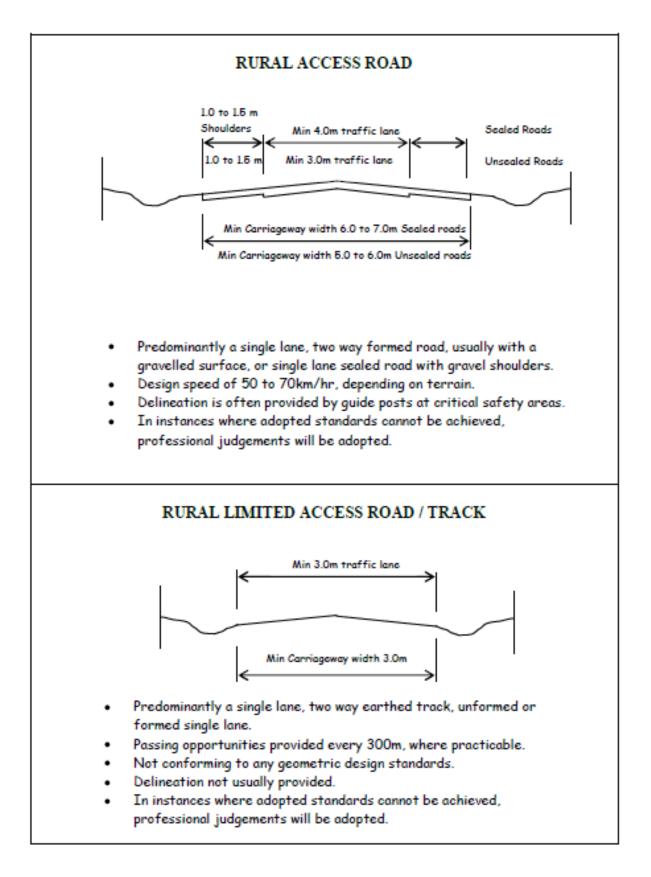
Each year's annual program is based on an annual review of the 10 year forward capital program with current year works being prioritised on the basis of road category, traffic type & volume, road condition, maintenance consumption, associated risk and customer request.

The 10 year forward capital program is regularly reviewed by Council taking into account economic capacity, road category, traffic type and volume, road condition, maintenance consumption, associated risk and customer request.

APPENDIX B – STANDARDS FOR UPGRADING AND RENEWAL OF ROAD ASSETS



APPENDIX B – STANDARDS FOR UPGRADING AND RENEWAL OF ROAD ASSETS



APPENDIX C – DESCRIPTION OF HAZARD AND HAZARD RESPONSE

PAVEMENTS								
Description of Hazard	Response Time by Classification							
	Link Road	Collector Road	Access Road	Minor Road				
Obstructions and Substances in Traffic Lane								
Materials fallen from vehicles, dead animals, wet clay and other slippery substances, hazardous materials, accumulation of dirt or granular materials on the traffic lane of sealed roads	3 days	1 week	1 week	Minor Roads not generally maintained – recognition of defects and hazards to be in accord with instruction from Coordinator Works				
Ponding of water >300mm deep, fallen trees, oil spills, stray livestock.	24 hours	3 days	1 week	As above				
Pavement of Surface Defects								
Potholes in traffic lane of a sealed pavement greater than 300mm in diameter and greater than 100mm deep or in the traffic lane of an unsealed pavement greater than 500mm diameter and 150mm deep	1 month	2 months	3 months	As above				
Deformations greater than 100mm under a 3m straight edge	1 month	2 months	3 months	As above				
Edge drops onto unsealed shoulder greater than 100mm	1 month	2 months	3 months	As above				
	Drainage							
Damaged or missing drainage pit lids, surrounds, grates, in pedestrian areas or traffic lanes.	1 Month	2 months	3 months	As above				
	OADSIDES							
Vegetation - Trees,	Shrubs ar	nd Grassed	Areas					
Tree limbs or trees that have been classified as in danger of falling and causing a danger to the public	24 hours	3 days	1 week	As above				
Trees, shrubs or grasses that have grown to restrict design sight distance to intersections or restrict viewing of safety signs Vegetation intruding within an envelope over roadways from the back of shoulder and/or kerb and a minimum of 5m height clearance over pavement and the trafficable portion of shoulders.	1 month 3 months	2 months 6 months	3 months 12 months	As above As above				
Safety signs missing, illegible or damaged making them substantially ineffective	1 month	2 months	3 months	As above				
Guideposts missing or damaged at critical locations making them substantially ineffective Safety barriers and fencing missing or damaged at critical locations making them substantially ineffective	3 months 3 months	6 months 6 months	12 months 12 months	As above As above				
Pavement markings missing, illegible or confusing at a critical location	1 month-	2 months	3 months	As above				
STRUCTURES								
Damage affecting structural performance.	24 hours	24 hours	1 week	As above				

APPENDIX C – DESCRIPTION OF HAZARD AND HAZARD RESPONSE

FOOTPATHS AND PATHWAYS							
Footpath Classification	Primary Access Route	Secondary Access Route					
Defective pedestrian areas with a step greater than 25mm	6 months	12 months					
Vegetation which presents a physical hazard to the public over pedestrian/bicycle paths, intruding into a clearance envelope between the edges of path and a minimum of 2.5m height clearance over path.	6 months	12 months					

When Council inspects or is notified of a hazard, Council will rectify it if possible, or provide appropriate warning within the response time indicated. Where, because of the nature of the repair required, level of resources required or workload, it is not possible to rectify within the time shown, appropriate warning of the hazard is to be provided until the repair can be completed

Appropriate warning could include, for example:

- Provision of warning signs,
- Traffic control action
- Diverting traffic around the site,
- Installation of a temporary speed limit,
- Lane closure,
- Closure of the road to use by certain vehicle (eg a load limit), or
- Road closure
- Or any other measure which reasonably addresses the duty of care to road users.

Minor roads are inspected on an as needed basis and repair works will be attended to when resources become available.

APPENDIX D – ROAD AND FOOTPATH HIERARCHY MAPS